Trail Name	Current Use	Proposed	Trail Description	Justification
		Change	(length, width)	
<u>Peralta</u>	Hiking,	Hiking and	Approx. ¾ mile;	Peralta Hills trail connects from the lower portion/main entrance of Santiago Oaks to Anaheim
<u>Hills Trail</u>	biking <i>,</i> equestrian;	equestrian use only;	single-track.	Hills Trail and runs parallel to Oak Trail. Bikes coming from the main park entrance travel uphill on Oak Trail to access the eastern and northeastern sections of the park towards Irvine Regional
	Bidirectional.	bidirectional.		where much of the bike traffic is located. Peralta Hills is primarily used by hikers and some
				equestrians. Limiting Peralta Hills to hikers and equestrians only is anticipated reduce potential impacts/safety concerns and crowding by limiting trail use to those travelling at slower speeds.





Peralta – bottom, near Wilderness Trail





ATT OF OFFICE



Trail Name

Chutes Ridgeline

Current Use Hiking, biking, equestrian;

Bidirectional.

Proposed Change Bikes only; downhill only.

Trail Description Justification (length, width)

Approx. ³/₄ mile; single-track.

Chutes Ridgeline connects Santiago Oaks to Irvine Regional and is primarily used by bikes going downhill to Irvine Regional. Limiting Chutes Ridgeline to bikes downhill only is anticipated to reduce potential impacts/safety concerns and crowding while maintaining the user experience enjoyed by many bikers on this trail. There will be no change to the 10mph park speed limit. The parallel, lower trail (Chutes) connecting Santiago Oaks to Irvine Regional will still be available for multiuse, bidirectional travel.



Chutes Ridgeline - top, at Santiago Oaks trailhead




Chutes Ridgeline - bottom, near Irvine Regional







Trail Name	Current Use	Proposed Change	Trail Description (length, width)	Justification
<u>Yucca</u> <u>Ridge Trail</u>	Hiking, biking, equestrian; Bidirectional.	Hiking, biking, equestrian; downhill only.	Approx. ½ mile; single-track.	Yucca Ridge Trail connects Anaheim Hills to the trails in the inner canyon of the park. This trail is heavily used by all user groups. Access being limited to downhill only is anticipated to ease congestion and reduce the amount of users on the trail. There will be no change to the 10mph park speed limit. Hikers, equestrians, and bikers can use the adjacent Coachwhip Trail to travel uphill.



Yucca – bottom, near Cactus/Bumblebee

PROPOSED PILOT PROJECT - TRAIL USE DESIGNATIONS







<u>Cactus</u>	
Canyon	

Trail Name Current Use

Hiking, biking,

equestrian;

Bidirectional

Proposed Change

Hiking, biking,


downhill only.

equestrian;

(length, width) Approx. ½ mile; single-track

Justification Trail Description

Cactus Canyon Trail connects Barham Ridge to the trails in the inner canyon of the park. This trail is heavily used by bikes traveling downhill on berm turns. Access being limited to downhill only will ease congestion and reduce the amount of users on the trail. There will be no change to the 10mph park speed limit. Hikers, equestrians, and bikers can use the adjacent Coachwhip Trail and Bumble Bee/Mountain Goat Trails to travel uphill.



Cactus Canyon - view of whole trail from Bumblebee



Cactus Canyon - top, near Barham Ridge

PROPOSED PILOT PROJECT – TRAIL USE DESIGNATIONS





Trail Name	Current Use	Proposed Change	Trail Description (length, width)	Justification
<u>Pony Trail</u>	Hiking, biking, equestrian; Bidirectional.	Hiking and equestrian use only; bidirectional.	Approx. ¼ mile; fire road.	Pony Trail is one of two entrances from the South end of the park. This trail is currently highly used by equestrian riders. Limiting Pony Trail to hikers and equestrians only is anticipated reduce potential impacts/safety concerns and crowding by limiting trail use to those travelling at slower speeds. Bikes are able to enter and exit the area via Santiago Creek Trail rather than using Pony Trail.





PROPOSED PILOT PROJECT - TRAIL USE DESIGNATIONS



PROPOSED TRAIL USE CHANGES (ALISO AND WOOD)

Trail Name

Lynx Trail


Hiking, biking, equestrian; Bidirectional.

Current Use

Proposed Change Bikes only, downhill only. Trail Description (length, width) Approx. ½ mile; single-track.

Justification

Cholla and Lynx are parallel trails that connect Wood Canyon and West Ridge. Cholla is heavily used by both hikers and bikers while Lynx is more heavily used by bikes, with the preferred route of travel for bikes going downhill. Limiting Lynx to downhill bikes only is anticipated to reduce potential impacts/safety concerns and crowding while maintaining the user experience enjoyed by many bikers on this trail. There will be no change to the 10mph park speed limit. As an alternate to Lynx, hikers will still be able to travel down Cholla or Rock-It trail further south.





PROPOSED PILOT PROJECT – TRAIL USE DESIGNATIONS



PROPOSED TRAIL USE CHANGES (ALISO AND WOOD)

Trail Name

Proposed Change Current Use

Cholla Trail

Hiking, biking, equestrian;

Bikes: uphill only. Bidirectional. bidirectional.

Trail Description (length, width) Approx. ½ mile; Other users remain single-track.

Justification

Cholla and Lynx are parallel trails that connect Wood Canyon and West Ridge. Cholla is heavily used by both hikers and bikers while Lynx is more heavily used by bikes. Limiting Cholla bike travel to uphill only is anticipated to reduce crowding concerns and also maintain, along with the Lynx/Wood Canyon/West Ridge trails, a looped route for bikes in this area of the park.



Cholla – bottom third, near Wood Canyon



PROPOSED PILOT PROJECT – TRAIL USE DESIGNATIONS June 2021



PROPOSED TRAIL USE CHANGES (LAGUNA COAST)

Trail Name	Current Use	Proposed Change
<u>Laguna Ridge Trail</u>	Hiking and biking; Bidirectional.	Bikes only, downhill only.

Trail Description (length, width) Approx. 1 ¼ miles; single-track.

Justification

Laguna Ridge Trail provides access from Laguna Canyon Road to the interior of the park, connecting to Bommer Ridge. The portion of the trail nearing the Road is extremely steep. This trail is currently heavily used by bikes going downhill, and limiting it to downhill bikes only is anticipated to reduce potential impacts/safety concerns and crowding while maintaining the user experience enjoyed by many bikers on this trail. There will be no change to the 10mph park speed limit. A nearby trail, Big Bend Trail, runs parallel to Laguna Ridge and can be used by hikers to access the interior of the park north of Laguna Ridge Trail.



Laguna Ridge – top, near Bommer Ridge





Laguna Ridge – bottom, near Stagecoach

PROPOSED PILOT PROJECT – TRAIL USE DESIGNATIONS



PROPOSED TRAIL USE CHANGES (LAGUNA COAST)

Trail Name	Current Use	Proposed Change
<u>Old Emerald Trail</u>	Hiking and biking; Bidirectional.	Bikes: downhill only. Hikers remain

wnhill nain bidirectional.

Trail Description (length, width) Approx. ¾ mile; single-track.

Justification

Old Emerald Trail connects Bommer Ridge Trail to Emerald Canyon Trail. It is currently heavily used by both hikers and bikers, with bikers primarily travelling downhill. As there is no comparable alternate route for hikers, multiple use is recommended for this trail. Limiting bike travel to downhill only is anticipated to reduce crowding concerns while maintaining the user experience enjoyed by many bikers on this trail. There will be no change to the 10mph park speed limit.



PROPOSED PILOT PROJECT – TRAIL USE DESIGNATIONS June 2021



q